



#### **CONTRIBUTORS**

Courtesy State Library Victoria Parks Victoria

Simone Adams
Tony Ballino
Kathie Maynes
David & Debbie Hibbert



## HISTORIC FACTSHEET

#### CORA LYNN FALLS

Name: Cora Lynn Falls


**Location:** Marysville

Type: Medium sized Cascade

Track: Medium Grade

**GPS:** S37.559679, E145.877869

Located near the Cambarville Historic Township and Day Visitor Area, Cora Lynn Falls is one of the more popular medium sized waterfalls in the Marysville area.



Cora Lynn Falls is a cascading style waterfall found along the Cumberland Walking Track. The track commences opposite the entrance to the Cambarville Day Visitor Area, off the Woods Point Road in the Yarra Ranges National Park. It is one of a series of beautiful waterfalls in the Marysville area. Others include Steavenson Falls, Keppel Falls, Phantom Falls and the Cumberland Falls. While Cora Lynn is smaller than both the Steavenson and Keppel Falls, it remains popular thanks to the close proximity of the viewing platform to the falls.



## HISTORIC FACTSHEET

#### CORA LYNN FALLS

Cora Lynn Falls avoided major damage during the 2009 Black Saturday Bushfires, thanks to its dampness and location deep in a protected valley. The surrounding area was devastated, which is evidenced by the dead timbers visible along the walk track.

The Cora Lynn Falls carpark is around 920 metres above sea level, while the Falls is around 860 metres above sea level (a drop of 60 metres).

Always be aware of wildlife when driving in the bush and ensure you wear appropriate clothing for the bush and time of year. Conditions can change quickly in alpine areas, so dress appropriately and always let people know of your travel plans.

It is always best to carry water with you when walking in the bush and always let someone know of your travel plans. Please obey fire regulations during the fire season.

The Cambarville Day Visitor Area, which has toilets, interpretative signage, a memorial plaque on a rock, picnic tables, and one undercover picnic table.



The track to Cora Lynn Falls near Marysville circa 1920

Photographer George Rose Courtesy State Library Victoria



### TIMELINE

Circa 1860 The Cora Lynn Falls, close to the old Yarra Track, was first

discovered during a period when thousands of miners flocked to the

area hoping to find riches.

**7 April 2010** Artworkz conducted a photoshoot of falls.

**12 December 2012** Artworkz conducted a photoshoot of falls.

August 2013 Artworkz commenced work on this factsheet.

11 May 2017 Artworkz conducted a photoshoot of falls.





Cora Lynn Falls, Marysville circa 1920

Photographer George Rose - Courtesy State Library Victoria





Rose Postcards from the 1920s of Cora Lynn Falls

All photographs courtesy Simone Adams 2011 - Photographer George Rose






THE ROSE SERIES, P. 2327

CORA LYNN FALLS, MARYSVILLE, VICTORIA

Rose Postcards from the 1920s. Cora Lynn Falls

Photographer George Rose - Courtesy State Library Victoria



Located near the Historic Cambarville Village on the Marysville-Woods Point Road, this little waterfall offers much. There is a short walk to the Falls from the carpark area.

- CORA LYNN FALLS 2012 -



Looking downstream from the Cora Lynn Falls lower viewing platform

## CORA LYNN FALLS 2012 -



One of the picturesque views as you descend the steps to the bottom of the Falls

#### CORA LYNN FALLS 2012 -



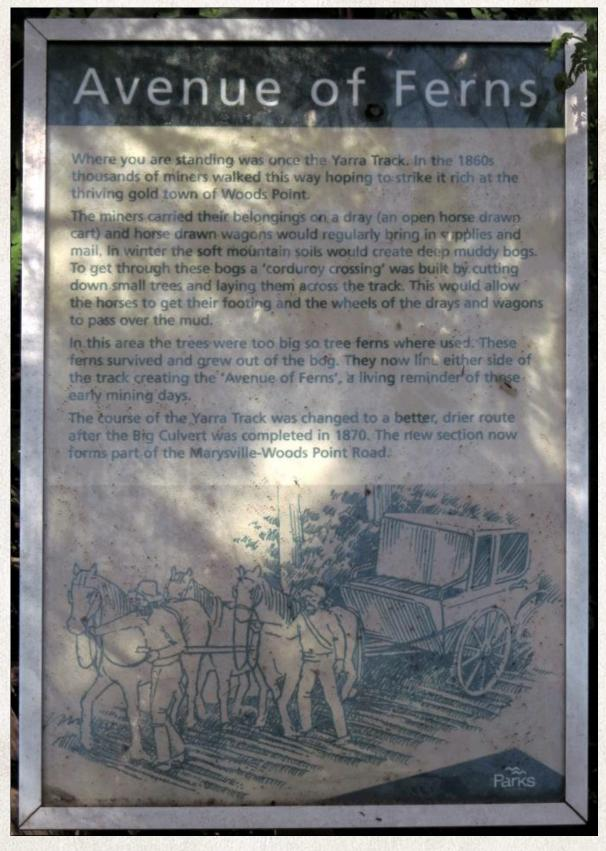
One of the picturesque views as you descend the steps to the bottom of the Falls

### CORA LYNN FALLS 2012 -



The stairs leading down to the lower viewing platform





Signage along the Cora Lynn Track in 2012

## FEATURED PANORAMA


Cora Lynn Falls, near Marysville in 2012

This 180 degrees
Panorama was taken
with a budget camera
and shows the
beautiful Cora Lynn
Falls in a manner
not often seen.

As can be seen, it was a stunning day for visiting this little hidden wonder.

The walk to the bottom of the Falls from the parking area took me just ten minutes.

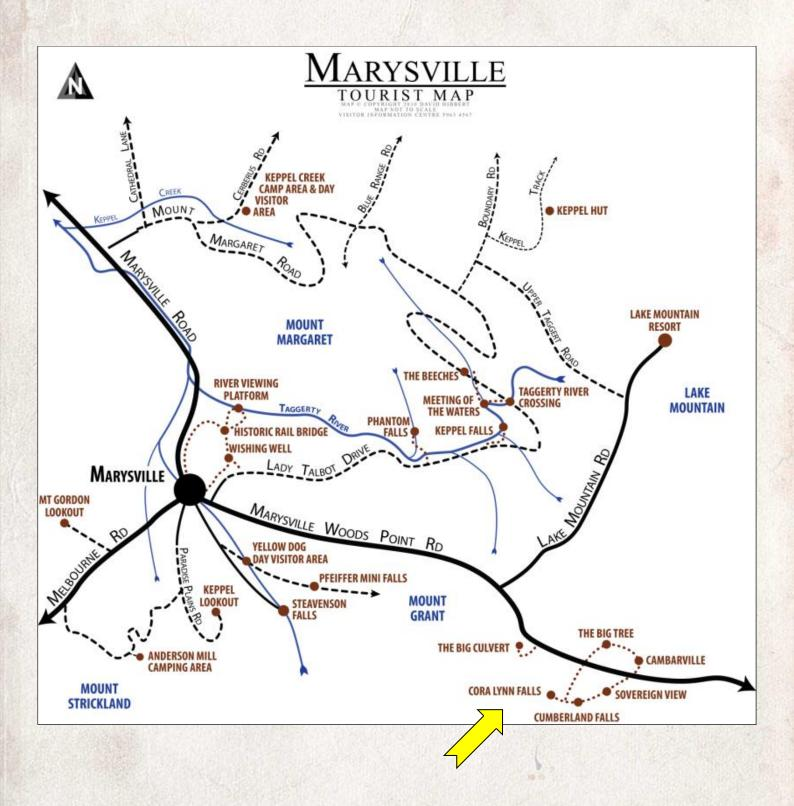
After I walked to the Falls, I retreated to Cambarville and had a cuppu in the new picnic area.



CLICK HERE FOR A LARGER YERSION

# HISTORIC FACTSHEET

#### MAP





Artworkz,

Serving the Community