


The Fraser Block of Lake Eildon National Park is located in Coller Bay in Central Victoria and is home to two dedicated nature walks (see separate brochures) as well as other walks that include strenuous to easy grades. These include:

- Candlebark Gully Nature Walk (easy)
- Perfect Cure Creek Nature Walk (easy)
- Estate Spur (hard)
- Point Mibus via Point Mead (medium)
- Point Cook (medium)
- Stones Outstation Via Point Cook (medium)

These waiks oner a large vallety of hora and faulta				
for the keen observer or naturalist to enjoy. The				
scenery and views of the water are especially				
beautiful during the early morning and late				
afternoons when long shadows illuminate the				
surrounding bushland.				

These walks offer a large variety of flore and found



### FEATURES

- Main Nature Walks are one hour return circuits
- Main Nature Walks have interpretative signage
- All walks have undulating walking paths
- Some walks offer steep hard walks
- Mostly well developed trails
- Trail markers generally used
- Native flora and fauna
- Heritage mining remnants
- Each walk changes as the seasons do
- Both walks are easily completed in one day
- Camping nearby (bookings essential)

Please respect the rights of others and take your rubbish home with you and recycle. Always be aware of snakes and do not feed the native animals. Children must be supervised at all times and always let someone know of your travel plans. When on the nature walks, please keep to the marked tracks and wear appropriate footwear as tracks can be extremely slippery when wet. Ensure you carry water in the hotter months.

### No Pets Allowed

Fees payable online at www.parkweb.vic.gov.au or phone 131 963 7days 9am to 5pm.

### ARTWORKZ TOURISM WEBSITE

#### www.esplash.me

Visit our website for local Visitor Information Centres.

Brochures have been produced by passionate volunteers to help promote our District.

Disclaimer: The authors have taken care to ensure this publication is correct, though please be aware that errors and omissions do occur.

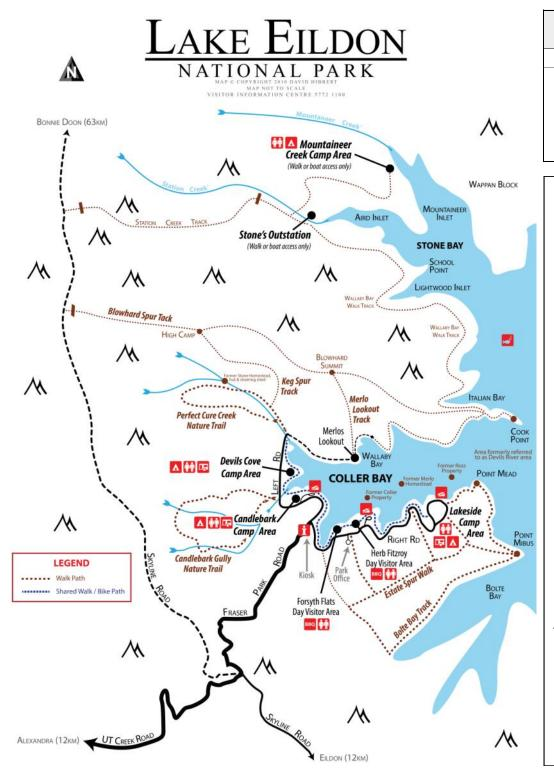
Brochure 142

# LAKE EILDON NP

# FRASER BLOCK NATURE WALKS




Shadowed by over 30 Mountains and on the banks of the beautiful Goulburn River and Lake Eildon. This is our playground!



		_	
DISTANCES From Fraser NP			1
ТО	DISTANCE	-	
Alexandra	12 km	-	
Eildon	14 km		
Bonnie Doon	63 km		
		]	100
Nature wal			
perfect way to unwind			1
and take some time out			
of your busy life.			2
Take your camera and			4
see what you can			5
captu			

Kangaroos, wallabies and wombats frequent these areas, as do a wide range of birds.

In the late 1800s, it is believed that prominent local miner John Merlo found a 50z gold nugget in the park area. More on this at stop 5 on the Perfect Cure Creek nature walk.



### FROM ALEXANDRA

- 1. Travel east on the Goulburn Valley Highway towards Eildon for 2 km.
- 2. Turn left at UT Creek Road.
- 3. Travel 9 km to Haines Saddle.
- 4. Descend 3 km to the office.
- Turn left and travel 1 km to the Candlebark Gully nature walks carpark (on the left) or 1.5 km to the Perfect Cure Creek nature walk carpark (just past the start of the gravel road).
- 6. Follow the map (left) for other walks.

## FROM EILDON

- 1. Travel north on the Skyline Road for 10 km, until you reach Haines Saddle.
- 2. Descend 3 km to the office and intersection.
- Turn left and travel 1 km to the Candlebark Gully nature walk's carpark (on the left, or 1.5 km to the Perfect Cure Creek nature walk carpark (just past the start of the gravel road).
- 4. Follow the map (left) for other walks.

Always let someone know of your travel plans, and avoid walking alone if at all possible. Basic Telstra mobile phone coverage is possible in some parts of the park, though having signal cannot be relied upon.